Appendix B -2

Photo Simulations







KEY MAP PHOTOSIMULATIONS

Source: ESRI Web Mapping Service, NYS Orthophotography, 2013


Scale: 1 inch = 300 feet




VDEIS



View 1: View of existing conditions from Darters Lane looking south towards the subject property




View 1: View of proposed conditions from Darters Lane looking south towards the subject property




View 2: View of existing conditions along Estates Terrace (western perimeter) looking south/southeast



View 2: View of proposed conditions along Estates Terrace (western perimeter) looking south/southeast



View 3: View of existing conditions from Starling Court (southern perimeter) looking north



View 3: View of proposed conditions from Starling Court (southern perimeter) looking north



View 4: View of existing conditions from Searingtown Road, looking north/northwest



View 4: View of proposed conditions from Searingtown Road, looking north/northwest